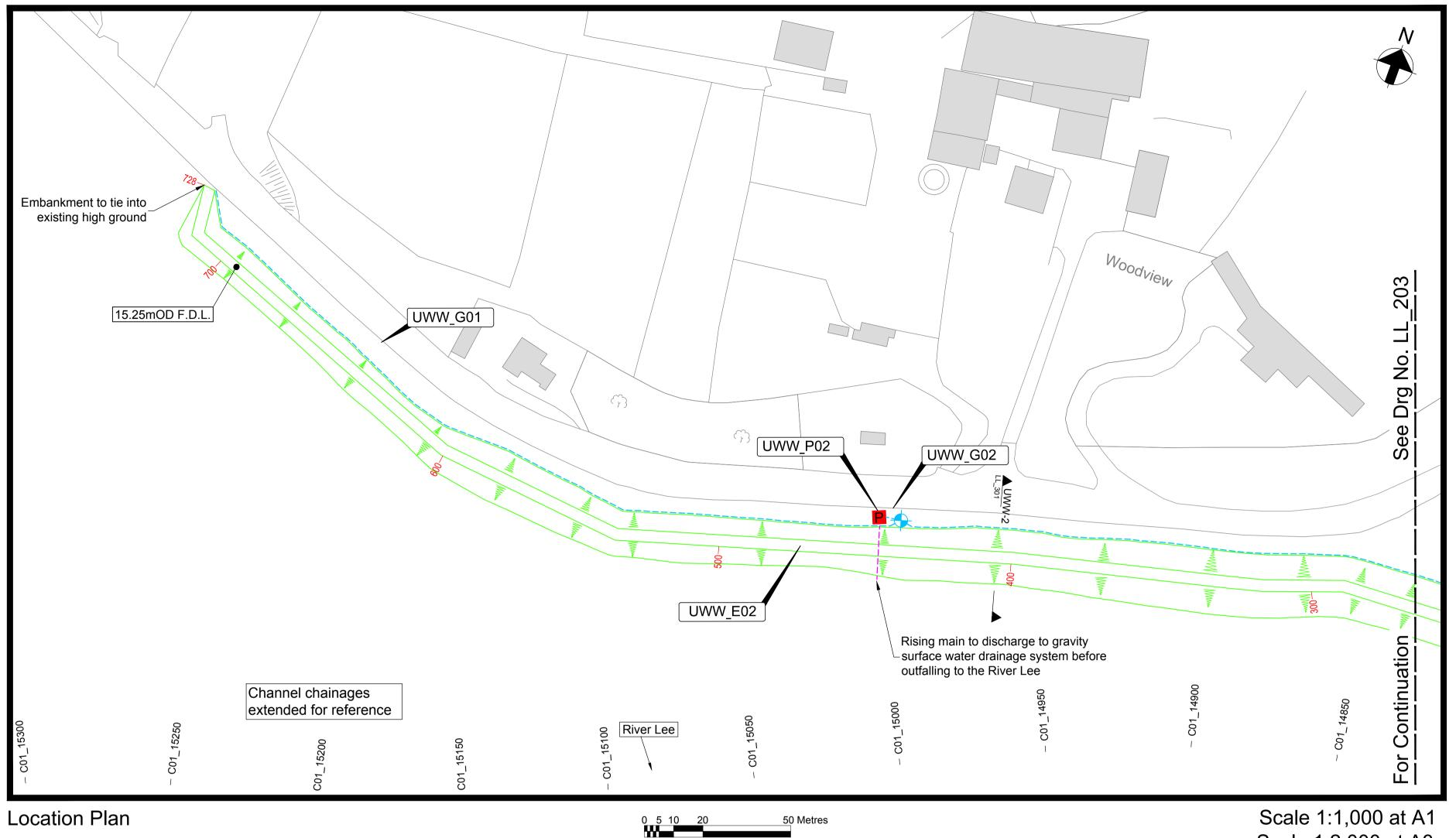
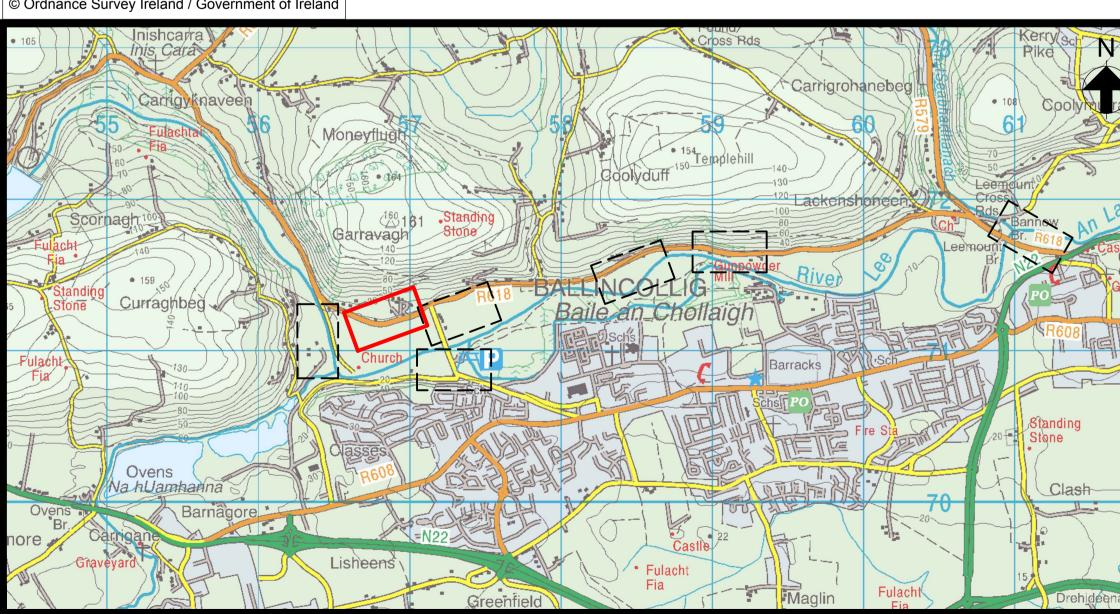
Lower Lee (Cork City) Drainage Scheme



Notes:

- Do not scale from drawing. 1.
- 2. Proposed works geometry and extents are subject to detailed design.
- 3. This drawing should be read in conjunction with all other Lower Lee (Cork City) Drainage Scheme Exhibition Drawings and Schedules.

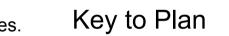


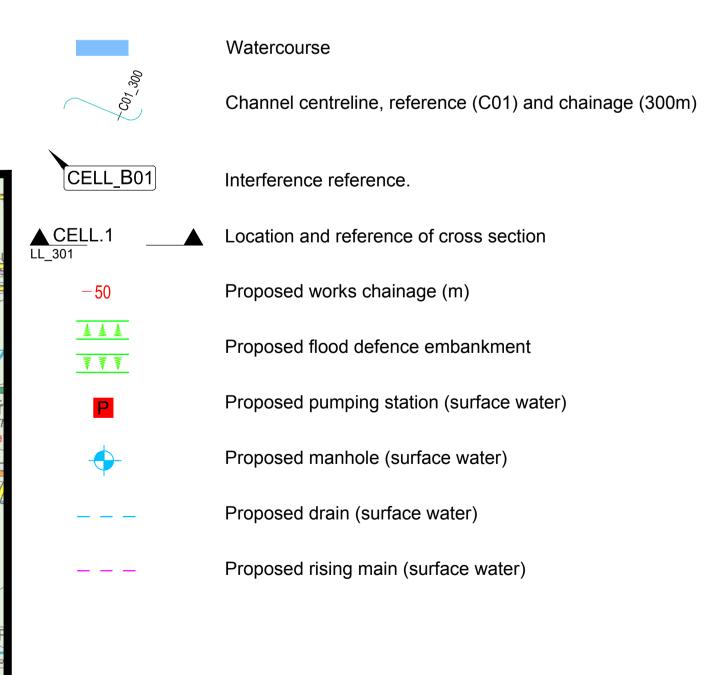
Ordnance Survey Ireland Licence No. EN 0002816 © Ordnance Survey Ireland / Government of Ireland

Key Plan

Scale 1:25,000 at A1 Scale 1:50,000 at A3

Scale 1:1,000 at A1 Scale 1:2,000 at A3





Interference Reference	Scheme Element Chainage (m) (DS-US)	Channel Chainage (m)	General Description of New Works
UWW_E02	0 to 728	C01_14753 to C01_15250	Proposed flood defence embankment to flood defence level of 15.25mOD, typically 2.0m above existing ground levels. Crest width to be 4m with 1 in 3 side slopes. Proposed flood defence embankment to tie into existing high ground at the western end and Inishcarra Road at the eastern end. Embankment is offset from the road to preserve the existing tree line. All drainage outfalls to be fitted with non-return valves.
UWW_G02	-	C01_14998	Existing access to be extinguished.
UWW_P02	-	C01_15000	Proposed surface water pumping station and rising main to operate during a flood event. All outlets to be fitted with non-return valves.
UWW_G01	-	C01_15175	Existing access to be extinguished.

Drg. No. LL_202 Proposed Flood Defences - Plan Layout (Sheet 2 of 30)



Issued for Exhibition December 2016



24 Grove Island, Corbally, Co Limerick, Ireland. Tel. + 353 (0) 61 345463 Fax.+ 353 (0) 61 280146



Cork City Council, City Hall, Anglesea Street, Cork, Ireland.

Tel. +353 (0) 21 4966222. Fax +353 (0) 21 4314238.



Cork County Council Headquarters, County Hall, Carrigrohane Road, Cork, Ireland. Tel: + 00 353 (0) 21 4276891 Fax: + 00 353 (0) 21 4276321



51 St. Stephen's Green, Dublin 2, Ireland.

Tel +353 (0) 1 647 6000 Fax +353 (0) 1 661 0747